



Subject Story Geography

Geography inspires children to become curious and fascinated about their world. It deepens a child's understanding and develops their skills to investigate human and physical processes. Children's knowledge of our diverse world (places, people, resources and natural and human environments) develops through comparisons of their local community with the wider world. We aim to stimulate the children's enthusiasm and curiosity about their surroundings and the wider world, through our teaching of Geography.

As part of our topic overview, aim to develop the children's knowledge of globally significant places and to teach a variety of skills including map reading. This ranges from helping reception children to talk about the features of his/her immediate environment, right up to how they may use maps, atlases, globes and digital/computing mapping to locate countries and describe features studied in Year Six.

National Curriculum for Geography states:

A high-quality geography education should inspire in pupils a curiosity and fascination about the world and its people that will remain with them for the rest of their lives. Teaching should equip pupils with knowledge about diverse places, people, resources and natural and human environments, together with a deep understanding of the Earth's key physical and human processes.

If you were to walk into Geography lessons at Morden, you would see:

- **Reference back to the unit title page** at the start of each lesson, focussing attention on the skills to be developed in the proceeding learning activities.
- **Retrieval practice** giving learners the chance to consolidate previous skills and knowledge.
- A wide range of physical resources including atlases, globes, and relevant nonfiction texts will help the children take ownership of their learning and develop their understanding of the subject.
- The use of key vocabulary throughout the school and children taking ownership of their learning teaching staff ensure key vocabulary is displayed throughout their interactive whiteboard slides as well as in displays and word banks so that the children are able to access them frequently. Children also have the opportunity to explain their key findings through a final topic lesson that allows them to express their ideas creatively using all learning from that topic.
- Relevant trips to extend and engage children within their learning —children experience either trips to encourage their learning and enable them to take part in a variety of different activities or a visitor to school to show them a range of resources and opportunities to further their learning of a topic.
- **Inclusivity** learning that is accessible for all.

Pupil Voice

- Year 1: 'I like learning about maps and making an aerial map of the school.'
- Year 2: 'I was excited to learn about the continents and countries, and to complete worksheet with keys to find continents.

- Year 3: 'I loved learning about the countries, seas and to use the map book to find them.'
- Year 4: 'We used different colours to colour in to reflect the times and weather of the hemispheres.'
- Year 5: 'I enjoyed learning more about other countries, map work and labelling them.'
- Year 6: 'It's been very interesting learning about how Climate change is affecting Earth and the research about pollution.'

An example of skills and knowledge progression within our Geography curriculum

| Locational Knowledge | Year 1 | Year 2 | Year 3 | Year 4 | Year 5 | Year 6 |
|-------------------------|---|---|--|---|---|---|
| | Our Country Name, locate & identify characteristics of the four countries & capital class of the United Kingdom & its surrounding seas; United Kingdom, England, Scotland, Warles, Marthere Enaland, town, city, village, say, beach, hill, mountain, London, Barlast Cardini, Edinburgh Capital City, world and, Capital City, world and, Capital City, world and, Capital City, world and, Cardini, Countries Cardini, Countries Cardini, Countries Cardini, Countries Cardini, Countries Cardiniand Cardiniand | Cur Wanderful World World World Mame & locate the world's 7 certiments & 5 ceans; England, Scotland, Scotland, Scotland, Scotland, Scotland, Scotland, Scotland, Scotland, Falling, east, ball, mountain, London, Belly, abach, hill, mountain, London, Belly, and may, certiment, occup, Europe, Arlice, Asia, Asia, North America, South | * The UK Name & locate counties & dither of the United Kingdom including capital dities, identifying human & physical characteristics including hills, mountains, rhems & sees, & hose a place has changed countly, country, town, and county, country, town, form, mountains, formers, human features, mountain, features, mountain, hills, mountain, country, asa, climate | All Around the World Parish Provided Palindrest's Locale the world's outfirle, ving maps to focus on South America, concentrating on environmental regions is well with the position is significance of latitude, longitude, founting Nauthern Hemisphere, Southern Hemisphere, Southern Hemisphere, Southern Hemisphere, Southern Hemisphere, Southern Hemisphere, Southern Hemisphere, The Tropics of Cancer & Capricano, Hemisphere, Southern Hemisphere, Tropics, of critically features, mountain, Hemisphere, Tropics, of critically features, Mountain, Hemisphere, Tropics, of Catterde, Inngitude, Equator, Martham Hemispherer, the Tropics of Cancer & Capricanon, Arctic & Americke, Americanon, Arctic & Americke, Carlos Americano, Arctic & Americano, Carlos Americano, Arctic & Americano, Carlos & Americano, Arctic & Americano, Arctic & Americano, Carlos & Americano, Arctic & Americano, Carlos & Americano, Arctic & Americano, Carlos & Americano, Carlos & Americano, Arctic & Americano, Carlos & Americano, Arctic & Americano, Arctic & Americano, Arctic & Americano, Arctic & Americano, Carlos & Americano, Arctic & Americano | The Amazing Americans 2 Enough for Everyone 4 Marvellous Maps 10 todate the world's contribie with a facus on Sastem 1 Surrego & Surreg | Our Changling World Exploring E |

Examples of learning

Reception – Map work



Year 4 - Clouds



Venus 2. Diagraphy of Earth

Year 3 - Playdough Earth



Year 3 & 4 enjoying Walton Firs

Rec-Where does Grandma live?




e?




Year 1 finding the continents of the world


Nursery - Treasure hunt



Examples of written work:







Successes for 2023 - 2024

- End of unit assessments were used by staff and children.
- Many trips/visitors were planned and enjoyed by the children.
- Monitoring showed that Geography lessons matched lesson plans, which matched progression documents.
- Children starting to understand and use Geography vocabulary appropriate to each unit of work.
- Diversity is reflected across LTP for Geography.

Priorities for 2024-2025

- Children will discuss their learning with confidence and apply to the world around them.
- Children will be able to explain the skills they are developing in each unit and use their knowledge to apply these independently.
- Children will complete end of unit assessments with confidence, awareness and a growth mind-set.

Ambitions for Geography at Morden Primary School

- To develop enquiring, curious minds through a practical approach and revisiting topics in more depth in subsequent years.
- We will engage and excite children by taking their geography learning outside of the classroom where possible; a field trip, exploring our local area or even our school grounds and through the use of technology to allow them to travel the world albeit in a virtual way.

Some websites you might find particularly interesting

https://www.bbc.co.uk/education/subjects/zcdqxnb

https://www.bbc.co.uk/education/subjects/zbkw2hv

http://www.crickweb.co.uk/links-geography.html

http://www.primaryhomeworkhelp.co.uk/geography/index.html

http://world-geography-games.com/continents.html